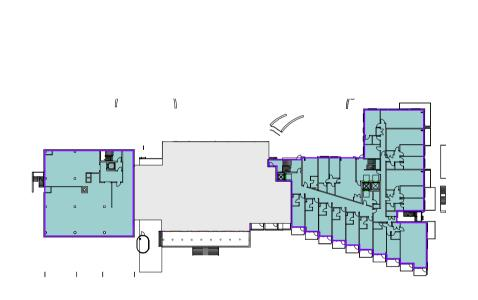
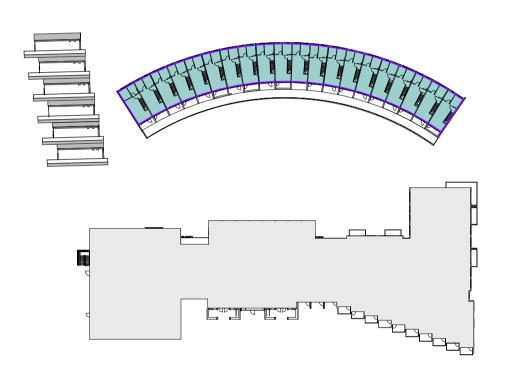


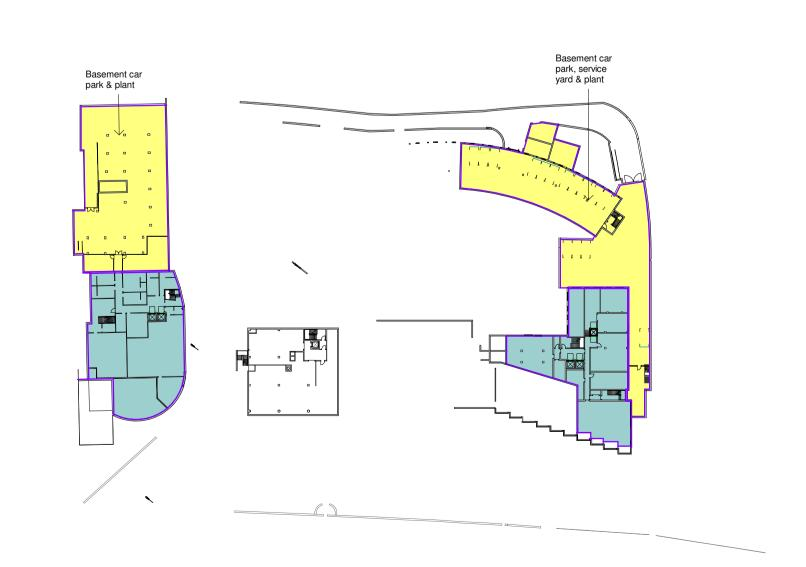
Ground and Upper Ground Hotel.
1:1000



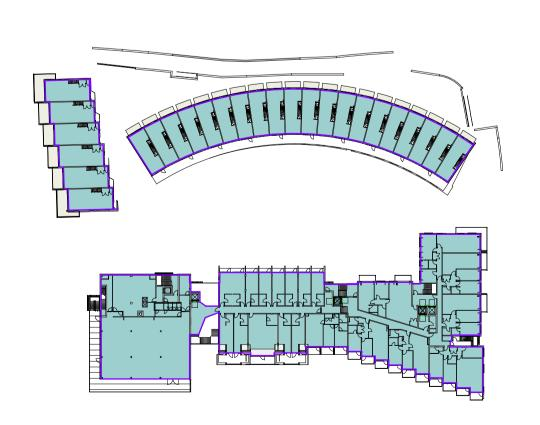
Lower Ground.
1:1000



Second Floor 1:1000



Basement 1 : 1000



First Floor. 1:1000

Notes

Do not scale from this document, unless for the purposes of planning applications where a scale bar is provided. Refer to figured dimensions only. All dimensions to be verified on site prior to construction. Report all discrepancies or ambiguities to the Document Originator immediately. This document is to be read in conjunction with relevant documents, drawings and standards.

00 - GIA - Total

* Excluding basement car park, service yard and plant 12,797.4sqm

2215.3 m² 23845.3 SF 1612.7 m² 17359.2 SF 1559.4 m² 16784.9 SF 4869.3 m² 52413.0 SF 3839.5 m² 41327.6 SF 916.5 m² 9864.8 SF 15012.7 m² 161594.9 SF

Rev	Date	Notes				Drn	Chk'd			
4		10 SCA	0 └/_ LE 1:10	10	20	30	4	0	50 m	
Document Originator										

020 7160 6000 01752 261 282 0117 923 2535

www.aww-uk.com

 $\Delta VVVVV$

London 106 Weston Street, SE1 3QB
Plymouth East Quay House, PL4 0HX
Bristol pivot + mark, 48-52 Baldwin Street, BS1 1QB
RIBA Chartered Practice

Client
Kingfisher Resorts Studland Ltd

AWW Project Number Project Stage
4561 STAGE 2

Project Title
Knoll House
Studland

Title Area Plans - GIA

Scale @ A1 Document Status
1:1000 SO

ProjectOrigin.VolumeLevelTypeRoleNumber4561AWWSIZZDRA72001